

3 Library Wing - North Elevation E7
Scale - 1:200

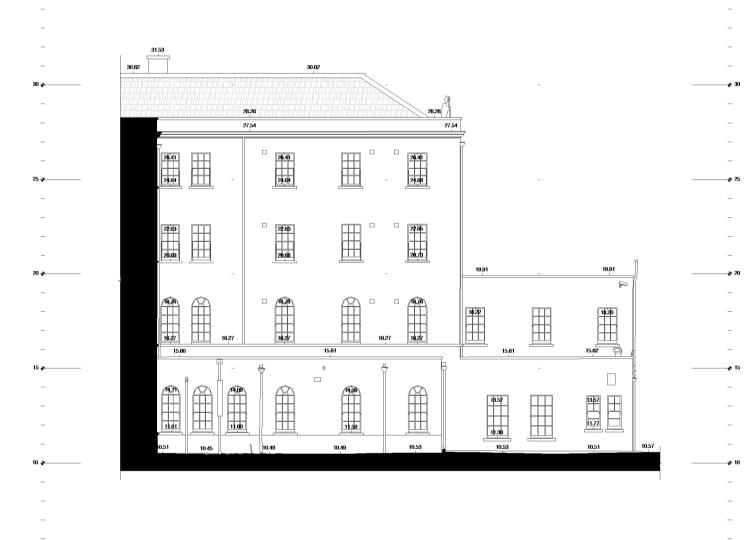
30 🍖

15 �-----

10 🏕

Library Wing - North Elevation E5
Scale - 1:200

4 Library Wing - West Elevation E8 Scale - 1:200



→ 25


→ 15

→ 10

25 🏕 -----

15 🏕 -----

10 🏽





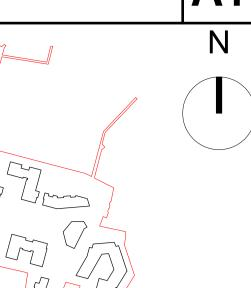
ALL DIMENSIONS TO BE CHECKED ON SITE NO DIMENSIONS TO BE SCALED FROM THIS DRAWING DRAWING IS TO BE READ IN CONJUNCTION WITH RELEVANT CONSULTANTS DRAWINGS

**→** 25

**→** 15

**→** 10

**——→** 5



DESCRIPTION STATUS CODE DESCRIPTION

## **ISSUED FOR PLANNING APPROVAL**

APPLICANT NAME

CWTC Multi Family ICAV acting on behalf of its sub-fund DBTR DR1 Fund

PROJECT NAME

Holy Cross College SHD

LOCATION

Holy Cross College, Clonliffe Road, Dublin 3 and Drumcondra Road Lower, Drumcondra, Dublin 9

Library Wing - Survey Elevations

PROJECT NUMBER DATE CLN-MCM-00-ZZ-M3-A-C0003 05/06/21 SCALE@ A1: DRAWN/CHECKED: As indicated

STATUS CODE: DRAWING NUMBER

CLN-MCM-E1-ZZ-DR-A-S-122



O'Donnell+Tuomey

mcculloughmulvinarchitects







